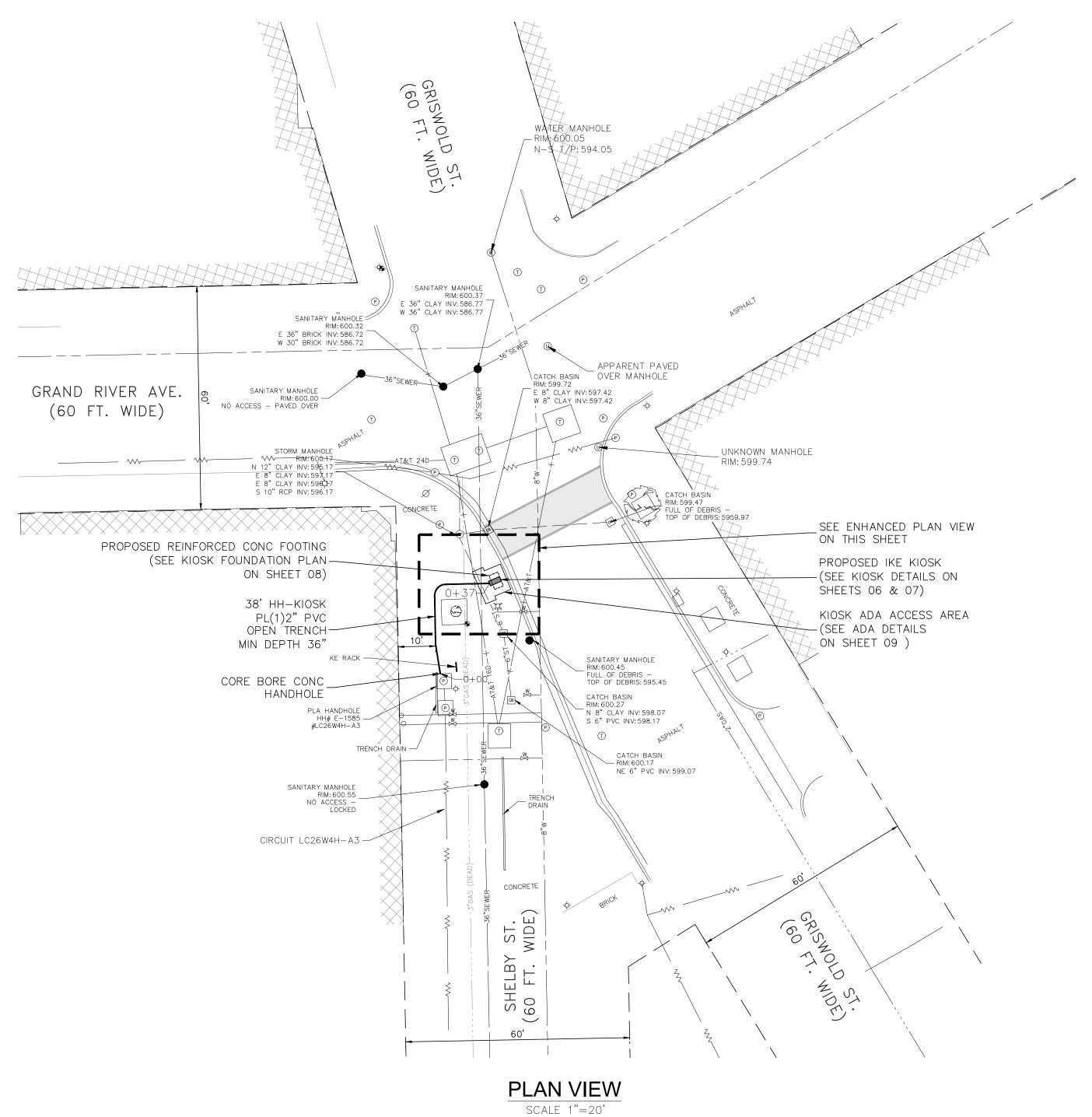


## ENHANCED PLAN VIEW

SCALE 1"=10'




## LEGEND

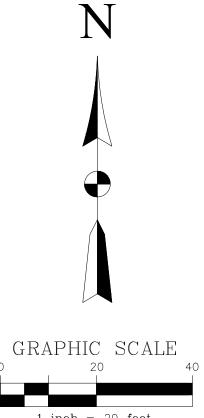
× 656.5 EX. SPOT ELEVATION   652 EX. CONTOUR   EX. WETLAND LIMITS   EX. RIGHT OF WAY   EX. QURDY   EX. QURB/PAVEMENT   HHHHHHHHHHHH   RT RACK   CURB/PAVEMENT   HHHHHHHHHHHHHHHHHHHHHHHHHHHHHHHHHHHH
PROP IKE KIOSK & FOUNDATION

$^{2}_{2}$   construction site safety is the responsibility of the contractor. Ne	IEITHER THE OWNER NOR THE ENGINEER SHALL BE
EXPECTED TO ASSUME ANY RESPONSIBILITY FOR SAFETY OF THE WORK, OF PI	PERSONS ENGAGED IN THE WORK, OF ANY NEARBY
COPYRIGHT © 2021 METRO ENGINEERING SOLUTIONS; ALL RIGHTS RESERVED.	

THE LOCATIONS OF EXISTING UNDERGROUND UTILITIES ARE SHOWN IN AN APPROXIMATE WAY ONLY AND HAVE NOT BEEN INDEPENDENTLY VERIFIED. THE CONTRACTOR SHALL DETERMINE THE EXACT LOCATION OF ALL EXISTING UTILITIES BEFORE COMMENCING WORK, AND AGREES TO BE FULLY RESPONSIBLE FOR ANY AND ALL DAMAGES WHICH MIGHT BE OCCASIONED BY THE CONTRACTOR'S FAILURE TO EXACTLY LOCATE AND PRESERVE ANY AND ALL UNDERGROUND UTILITIES.







Know what's **below.** 

1 inch = 20 feet (11"x17" 1 inch = 40 feet)