

### City of Detroit Inter-Departmental Communication

TO:

Richard Doherty, City Engineer

City Engineering/Department of Public Works

FROM:

Debra Singleton, Engineer

**Detroit Water and Sewerage Department** 

DATE:

September 30, 2019

RE:

Petition No. 1034

Request Outright Vacation Of A Portion Of The East/West Alley Located At 81

Erskine In The Block Bound By Woodward, Eliot, John R. And Erskine

The Detroit Water and Sewerage Department (DWSD) is in receipt of the subject petition. There are sewers and water mains located in the requested outright vacated streets and alleys. DWSD objects to the requested vacations unless complete plans are provided for the scope of the proposed project and the following conditions are met:

The sewers and water mains service no other properties and only service the properties owned by the Petitioner, if not the Petitioner must prepare relocation plans for the sewers and water mains signed by a Registered Engineer, DWSD approves the relocation plans, and the Petitioner grants satisfactory easements for the relocated sewers and water mains. The Petitioner is to bear the entire cost of the proposed relocation plans, including construction, demolition, permitting, inspection, survey, etc.

- If DWSD is to maintain ownership of any existing sewers or water mains satisfactory easements

must be granted by the Petitioner.

The entire work is to be performed in accordance with DWSD specifications and standards, all of the fees are to be deposited with DWSD in advance, to cover the necessary costs of permits and inspection.

Contact the DWSD Permits Section directly to discuss this petition. If you have any questions, please feel free to call me at (313) 267-8309 or Mohammed Fa Siddique at (313) 964-9245.

Sincerely,

Debra Singleton

**Engineer Permits Section** 

DS/MS/gl Attachments

CC::Mohamad Farhart, CSF

# City of Detroit City Engineering Division, Department of Public Works Survey Bureau

#### NOTICE OF PROPOSED CHANGE IN PROPERTY

			Date: <u>09/10/2019</u>
			Petition: x1034
	AT&T Telecommunication		
	Comcast Television (CATV)		Berm Use
	Detroit Edison (DTE)		
	Fire Department		Conversion to Easement
	Great Lakes Water Authority		
	Land Bank Authority		Dedication
	Michcon (DTE)		
	Planning & Development Department		Encroachment
	Public Lighting Authority		
	Public Lighting Department	X	Outright Vacation
	Police Department		
	Solid Waste Division, DPW		Temporary Closing
	Street Design Bureau, DPW		
	Street Maintenance Division, DPW		
	Traffic Engineering Division, DPW		
	Water and Sewerage Department		
ind the	etition drawing is attached. Property shown on the attached princicated. Kindly report (using the back of this sheet) the nature of y proposed change and the estimated costs of removing and rerocessary).	our	services, if any affected by
	ase return one copy to City Engineering Division, DPW within two ain one copy and print for you file.	) We	eeks of the submittal date.
Roi	n Brundidge, Director, Department of Public Works		
Ву:	Richard Doherty, CED DPW City Engineer		

TO: City Engineering Division, DPW 2 Woodward Ave., Suite 642 Detroit, Michigan 48226-3462

Survey Bureau: 313-224-3970

	roposed change in property (referred to on the other side of this sheet) would affect our es as follows:
	Not Involved
	Involved; but asking you to hold action on this petition until further notice.
	Involved; but no objections to the property change.
	Involved; objection to the property change.
	Involved; but no objections to the property changeprovided as easement of the full width of the public right-of-way (street, alley or other public place) is reserved.
	Involved; the nature of our services and the estimated costs of removing and/or rerouting such services are:
(Utility	or City Department)
Ву	
Title	
Date	
Area c	code – Telephone number

Petition: \_\_x1034

2/20/2018 wlw 09/10/2019

PETITION NO. 1034 WOODWARD MACK 22, LLC C/O NOWAK & FRAUS ENGINEERS 46777 WOODWARD AVE. PONTIAC, MICHIGAN 48342 BRAD W. BRICKEL PHONE NO. (248) 332-7931



## WOODWARD AVE.

10-24-2001 BRUSH  $\infty$ ERSKINE ST. 60 FT. WD 9 13 J.C.C. EASE ST. 60 FT 7 14 5 16 Pgs. 3 ART 18 J.C.C. Pgs. N V AC 731-33 1 20

JOHN R. ST. 60 FT. WD.



- OUTRIGHT VACATION

(FOR OFFICE USE ONLY)

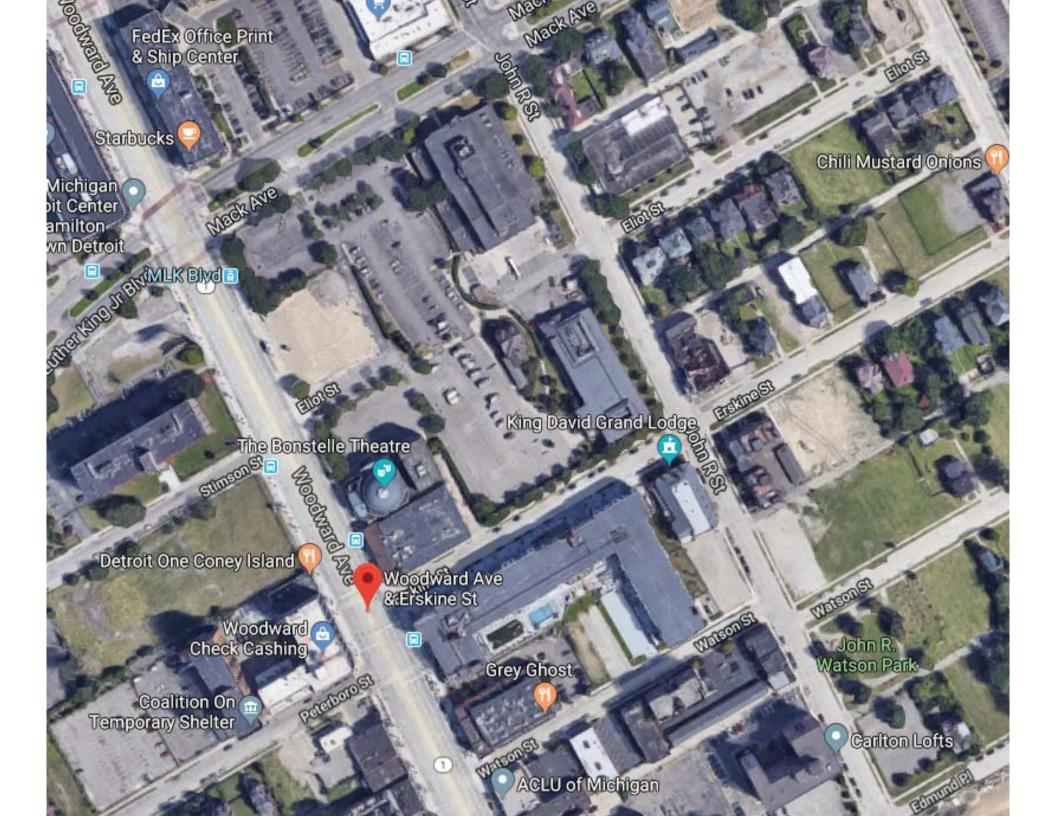
CARTO 29 A

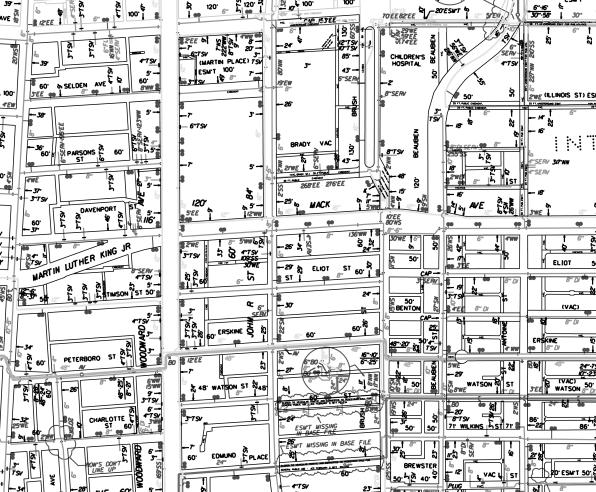
В							
A							
	DESCRIPTION	DRWN	CHKD	APPD	DATE		
	REVISIONS						
DRA	AWN BY SA	CHECKED					
DA'	09-10-19	APPR	OVED				

REQUEST TO OUTRIGHT VACATE
PUBLIC UTILITY EASEMENT LOCATED AT
81 ERSKINE STREET, RUNNING EAST/WEST
MIDWAY BETWEEN ERSKINE ST. AND ELIOT ST.

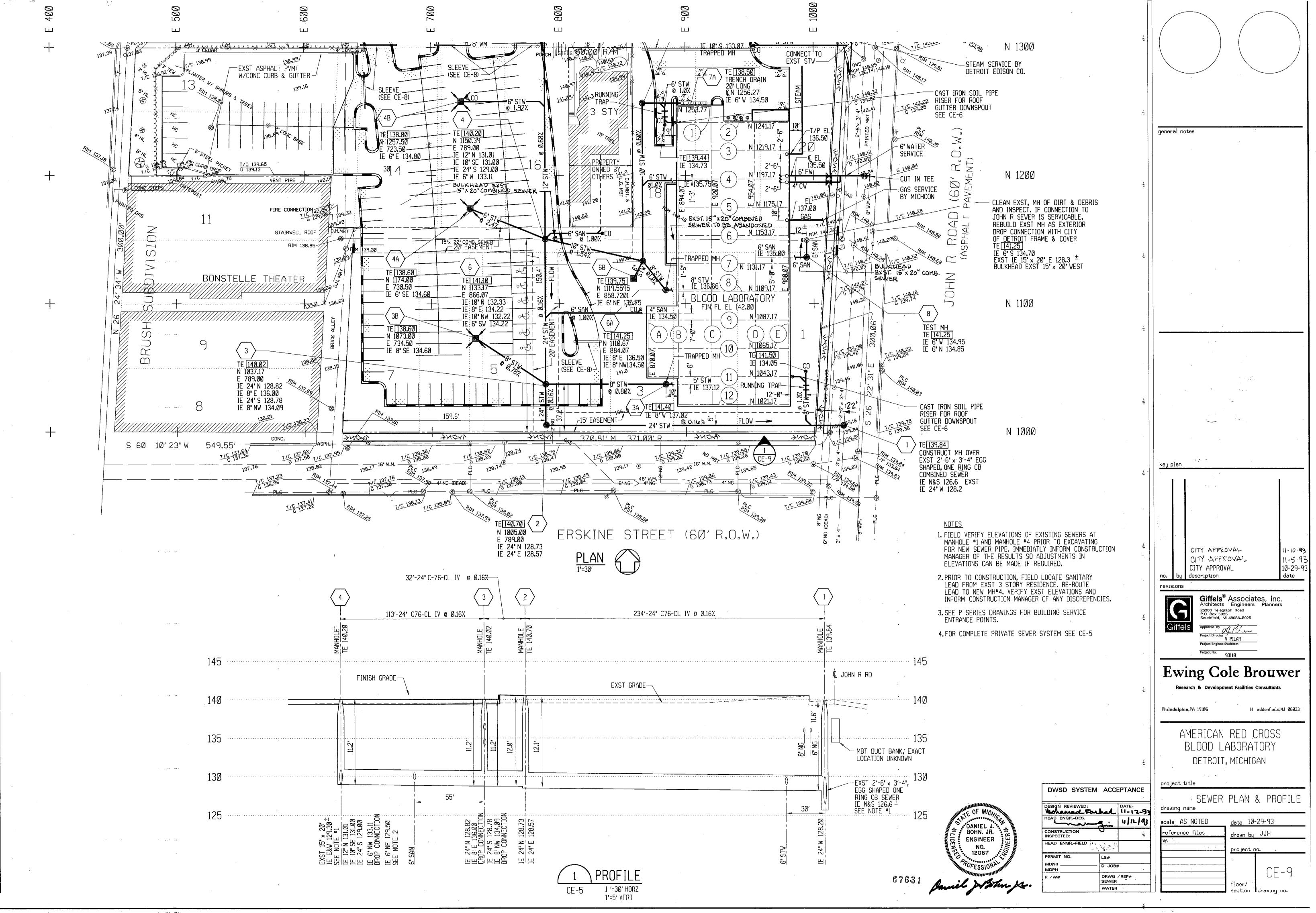
CITY OF DETROIT
CITY ENGINEERING DIVISION
SURVEY BUREAU

,	SORVET BUREAU
JOB NO.	01-01
DRWG. NO.	X 1034





CONN	RENEWAL AREA 3552.75  4 NHOR	98 SAND SANDELSANDS OF SAND SAND SAND SAND SAND SAND SAND SAND	99-21	WEWAL SE SE	VACATED
8 8 8 8 8 8 8 8 8 8 8 8 8 8 8 8 8 8 8	NEMEDICAL  120 Social MACK AVE 86  PCI-20 13'-6"	641.27	120' 425' MAG DWSD PCI - 20 1973	102.76 120.14	13' - 6" 1030'
15.2° DNSD 32.2° DNSD	R SS 10 20 61 50 7 20 50 50 50 50 50 50 50 50 50 50 50 50 50	9 1884 BRICK SUBN	50   178   150	12.4°	1200 1200
16 89 18 18 18 18 18 18 18 18 18 18 18 18 18	19.877   125   20 ESMT   12   1980   278   15   18   12   12   12   12   12   12   12	79.54 50 - ELIOT ST 50	000 000 000 000 000 000 000 000 000 00	503 0 35 129 0 0 R3092 1	R3075   60 2 5 1 1 1 1 1 1 1 1 1 1 1 1 1 1 1 1 1 1
SUBN. 50'	1 1 1 1 1 1 1 1 1 1 1 1 1 1 1 1 1 1 1	CONN IN CENTER OF	EACH, LOT. 2	38 R3092 1128 110 110 110 110 110 110 110 110 110 11	15"x20" IS 1879 9 (VAC) BENTON
*5400 9.92 10.00 1	Sec. 70   Sec.	WHO THE STANDARD STAN	60, 70 4 1 1 184.0	2006 • 3096 87. 2006 100. 37. 2006	8.5 8.5 15 15 120 1 1 1 1 1 1 1 1 1 1 1 1 1 1 1 1 1 1
State 1 1 1 1 1 1 1 1 1 1 1 1 1 1 1 1 1 1 1	55.75	9 PARK LOTS 15 #2337	50/ 15" × 20"   50/ 15" × 20"   60/ 15" × 20' × 2	8" x24" 25 8" x24" 25 00 80 96 84 20" 20 00 00 00 00 00 00 00 00 00 00 00 00	700 00 00 00 00 00 00 00 00 00 00 00 00
PONT (200 PP) (200 PP	12"CR O 33   20   00   00   00   00   00   00	BASE MIN DOWN MA SO SERVICE AND CONVERTING AND CONV	TCH SO TO PEDESTRIAN MALL FOR STORM	G/E 1525	15" 20"   E   C   C   C   C   C   C   C   C   C
ST 7/2 150 MP 12 1/2 1/2 1/2 1/2 1/2 1/2 1/2 1/2 1/2	** ROLL 6901  3 3 5 5 9 RUSH'S SUB OF PARK LOT 15-16-17 6 17 6 17 6 17 6 17 6 17 6 17 6 1	27 1873 15" x20" 1873 BLK. 7 7 8 1 1 1 1 1 1 1 1 1 1 1 1 1 1 1 1 1	100 SA	5 R2475 15" x20"	50: WILKINS &
PSF 1910 0 DH	1	CORD 10 VENCUAL TRATTE AND CONVENTED  ORNERAL PRINCIPAL TRATTE AND CONVENTED  ORNERAL	TO PEDESTRIAN MALL FOR POLLS 2475	395'x20'x2\\ 67\\ 67\\ 66\\ 66\\ 66\\ 70\\ 66\\ 70\\ 66\\ 70\\ 66\\ 70\\ 70	DE-AUBIEN 514   SEWER-NIBER 514   SEWER-NIBER 515   SEWER-NIBER 517   SEWER-NIBER
R910 17247 1915	8 DPW 1927 0100 50 80.33 50 BRUSH SUB'N OF PART 013 22	BRUSH SUBIN OF PART OF PART OF PART OF PART	ERUSH FARM SER	REWSTER ST 65 0	103 10 19 19 1 40 24.25 24.25 VAC. 1



#### Detroit Water & Sewerage Department Provisions for Relocation Due to Vacation for Petition No. 1034

Provided that the petitioner shall design and construct proposed sewers and to make the connections to the existing public sewers as required by the Detroit Water and Sewerage Department (DWSD) prior to construction of the proposed sewers,

Provided that the plans for the sewers shall be prepared by a registered engineer; and further

Provided that DWSD be and is hereby authorized to review the drawings for the proposed sewers s and to issue permits for the construction of the sewers, and further

Provided that the entire work is to be performed in accordance with plans and specifications approved by DWSD and constructed under the inspection and approval of DWSD; and further

Provided that the entire cost of the proposed sewers construction, including inspection, survey and engineering shall be borne by the petitioner; and further

Provided that the petitioner shall deposit with DWSD, in advance of engineering, inspection and survey, such amounts as the department deems necessary to cover the costs of these services; and further

Provided that the petitioner shall grant to the City a satisfactory easement for the sewers; and further

Provided that the Board of Water Commissioners shall accept and execute the easement grant on behalf of the City; and further

Provided, that the petitioner shall provide DWSD with as -built drawings on the proposed sewers; and further

Provided that the petitioner shall provide a one (1) year warranty for the proposed sewers; and further

Provided that upon satisfactory completion, the sewers shall become City property and become part of the City system. And any existing sewers that were abandoned shall belong to the petitioner and will no longer be the responsibility of the City.

06/30/14