

- TO: Richard Doherty, City Engineer City Engineering/Department of Public Works
- **FROM:** Debra Singleton, Engineer Detroit Water and Sewerage Department

DATE: August 18, 2016

RE: Petition No. 1095 Request to Outright Vacate a Portion of Hendricks St. in the Area Bound by DuBois St., Hunt St., Chene St. and Vernor Highway

The Detroit Water and Sewerage Department (DWSD) is in receipt of the subject petition. DWSD has water and/or sewer lines located within the area requested to be outright vacated. The vacation request will be denied unless at least all the following conditions are met:

- Petitioner prepares a relocation plan for DWSD utilities, signed by a Registered Engineer
- DWSD approves the relocation plan
- Petitioner grants DWSD a satisfactory easement
- The Petitioner is to bear the entire cost of the proposed plan, including construction, demolition, permitting, inspection, survey, etc.

The entire work is to be performed in accordance with DWSD specifications and standards. Deposit with DWSD, in advance, the whole amount necessary to cover the costs of permits and inspection.

It is imperative for the Petitioner to contact the DWSD Permits Section directly to discuss this petition. If you have any questions, please feel free to call me at (313) 267-8309 or Mohamed Boudali at (313) 964-9236.

Sincerely,

Debra Singleton Engineer Permits Section

DS/MB/mb Attachments

City of Detroit City Engineering Division, Department of Public Works Survey Bureau

NOTICE OF PROPOSED CHANGE IN PROPERTY

	Date: 04/25/2016
	Petition: <u>x1095</u>
AT&T Telecommunication	
Comcast Television (CATV)	Berm Use
Detroit Edison (DTE)	
Fire Department	Conversion to Easement
Michcon (DTE)	
Planning & Development Department	Dedication
Public Lighting Authority	
Public Lighting Department	Encroachment
Police Department	
Recreation Department	Temporary Closing
Solid Waste Division, DPW	
Street Design Bureau, DPW	X Vacation
Street Maintenance Division, DPW	
Traffic Engineering Division, DPW	
Water and Sewerage Department	

A petition drawing is attached. Property shown on the attached print is proposed to be changed as indicated. Kindly report (using the back of this sheet) the nature of your services, if any affected by the proposed change and the estimated costs of removing and rerouting such services (if necessary).

Please return one copy to City Engineering Division, DPW within two weeks of the submittal date. Retain one copy and print for you file.

Ron Brundidge, Director, Department of Public Works

By: Richard Doherty, CED DPW City Engineer

Date

Area code – Telephone number

City Engineering Division, DPW 2 Woodward Ave., Suite 642 Detroit, Michigan 48226-3462

The proposed change in property (referred to on the other side of this sheet) would affect our services as follows:

Not Involved

TO:

Involved; but asking you to hold action on this petition until further notice.

Involved; but no objections to the property change.

Survey Bureau: 313-224-3970

Involved; but no objections to the property change...provided as easement of the full width of the public right-of-way (street, alley or other public place) is reserved.

Involved; the nature of our services and the estimated costs of removing and/or rerouting such services are:

(Utility or City Department)

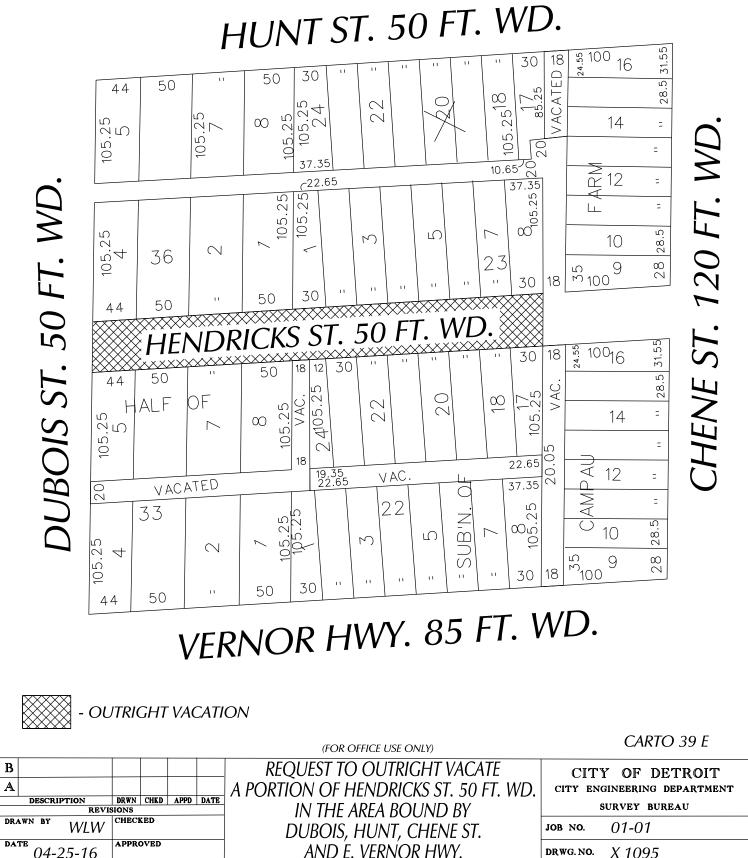
Ву

Title

PETITION NO. 1095 INTERSECTION CONSULTING GROUP 233 PARK AVE. SUITE 302 DETROIT, MICHIGAN 48201 C/O BRIAN R. ELLISON PHONE NO. 313 397-5863

04-25-16





Detroit Water & Sewerage Department Provisions for Relocation Due to Vacation for Petition No 1095

Provided that the petitioner shall design and construct proposed sewers and water mains and to make the connections to the existing public sewers and water mains as required by the Detroit Water and Sewerage Department (DWSD) prior to construction of the proposed sewers and water mains,

Provided that the plans for the sewers and water mains shall be prepared by a registered engineer; and further

Provided that DWSD be and is hereby authorized to review the drawings for the proposed sewers and water mains and to issue permits for the construction of the sewers and water mains, and further

Provided that the entire work is to be performed in accordance with plans and specifications approved by DWSD and constructed under the inspection and approval of DWSD; and further

Provided that the entire cost of the proposed sewers and water mains construction, including inspection, survey and engineering shall be borne by the petitioner; and further

Provided that the petitioner shall deposit with DWSD, in advance of engineering, inspection and survey, such amounts as the department deems necessary to cover the costs of these services; and further

Provided that the petitioner shall grant to the City a satisfactory easement for the sewers and water mains; and further

Provided that the Board of Water Commissioners shall accept and execute the easement grant on behalf of the City; and further

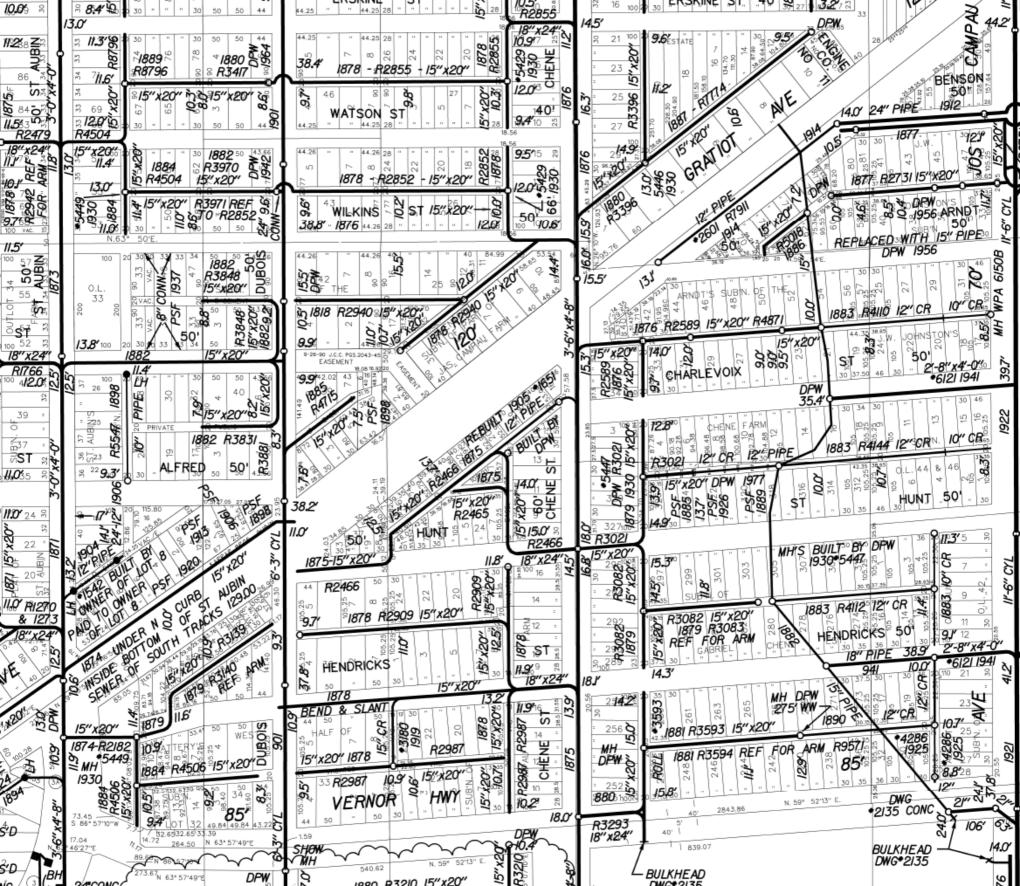
Provided, that the petitioner shall provide DWSD with as -built drawings on the proposed sewers and water mains; and further

Provided that the petitioner shall provide a one (1) year warranty for the proposed sewers and water mains; and further

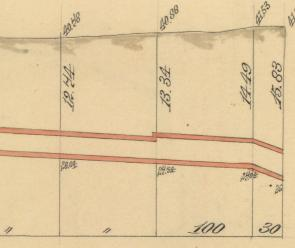
Provided that upon satisfactory completion, the sewers and water mains shall become City property and become part of the City system. And any existing sewers that were abandoned shall belong to the petitioner and will no longer be the responsibility of the City.

06/30/14



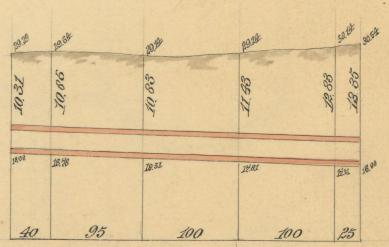


62 PROFILES OF SEWERSFOR RECEIVING BASTNS .___ HENDRICKS WATERLOO FATTIFR ST 152 40 100 100 30 40 100 30 Measured Length of Sewer 627 Ft Measured Thenorth of Server 629 Feet SEWER Size of Server 15×20" AND 18×24" IR.CB Grade " " 0.50 per 100 Ft John Sullivan Contractor , John Sullivan Contractor - Stile of Server 15x 20" 9NO 18x 24 "IR.CB Price per Epot . 55 cts Grade " " 0.50 per 100Ft Price per Fost , 55cts ST ST ST CHENE CHENE



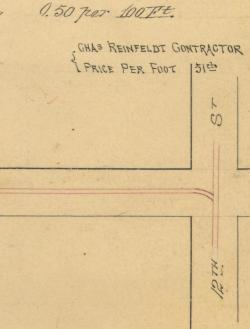
HALFIL S'T

V

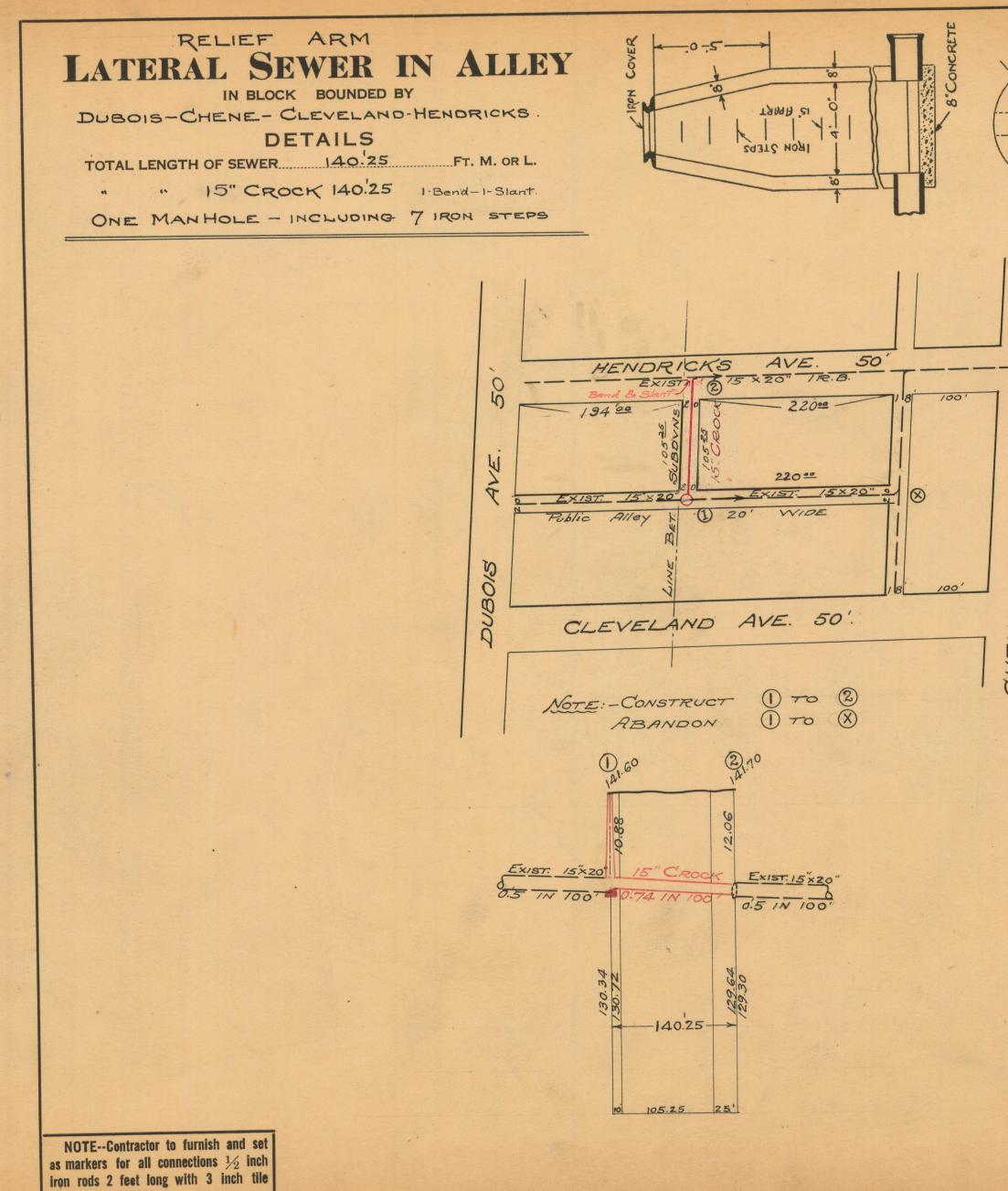


Mease Thenorth of Server 364 Ft Sive of Server 15 × 20 "IR.CB Grade " " 0.50 Ther 100 Ft.





2694



collar 6 inches long.



BKJ 44 E

II

OF

SECT'S

25102

SCALE	VERTICAL		"= 10'				
Jonn	HORIZO	NTAL	1"	= 100			
DRAWN	R3	CHECK NOTE BOOK					
TRACED	R3						
W.W.							