

City of Detroit Inter-Departmental Communication

TO:

Richard Doherty, City Engineer

City Engineering/Department of Public Works

FROM:

Debra Singleton, Manager II

Detroit Water and Sewerage Department

DATE:

August 12, 2015

RE:

Petition No. 686

Request for Conversion to Easement of the East/West and North/South Alleys in

the Block Bound by Binder, Winder, Wexford, and East Eight Mile Rd.

The above petition received by this office on May 28, 2015 has been reviewed. With regard to DWSD's interests, our comments are as follows

 Our records indicate that there is a sewer in the alleys. DWSD has no objections to the requested conversion to easements provided that the attached Provisions for Conversion to Easement are strictly followed.

If you have any questions, please call me at (313) 267-8309.

Sincerely,

Debra Singleton

Manager II

Claims and Permits

DS/gl Attachments

CC: Cheryl Porter, WBB Mohamad Farhat, CSF

City of Detroit City Engineering Division, Department of Public Works Survey Bureau

NOTICE OF PROPOSED CHANGE IN PROPERTY

		Date:	05/28/2015
		Petition:	x686
AT&T Telecommunication			
Cable Television (CATV)		Vacation	
Detroit Edison (DTE)			
Michigan Consolidated Gas (DTE)	¥	Conversion	to Easement
Fire Department		Dedication	
Planning & Development Department			
Public Lighting Authority		Encroachm	ent
Public Lighting Dept Communication Division			
Public Lighting Dept Overhead Line Division			
Public Lighting Dept Underground Division		Temporary	Closing
Police Department			
Recreation Department		Berm Use	
Sanitation Division, DPW			
Street Design Bureau, DPW			
Street Maintenance Division, DPW			
Street and Traffic Division, DPW			
Water and Sewerage Dept Sewer Design			
Water and Sewerage Dept Water Design			

A petition drawing is attached. Property shown on the attached print is proposed to be changed as indicated.

Kindly report (using the back of this sheet) the nature of your services If any) affected by the proposed change and the estimated costs of removing and rerouting such services (if necessary).

Please return one copy to City Engineering Division, DPW. Retain one copy and print for you file.

Ron Brundidge, Director, Department of Public Works

By: Richard Doherty, CED DPW City Engineer

TO: City Engineering Division, DPW 65 Cadillac Square, Suite 900 Detroit, Michigan 48226-2873 Survey Bureau: 313-224-3970

	roposed change in property (referred to on the other side of this sheet) would affect our es as follows:
	Not Involved
	Involved; but asking you to hold action on this petition until further notice.
	Involved; but no objections to the property change.
	Involved; but no objections to the property changeprovided as easement of the full width of the public right-of-way (street, alley or other public place) is reserved.
	Involved; the nature of our services and the estimated costs of removing and/or rerouting such services are:
(Utility	or City Department)
Ву	
Title	
 Date	

Area code – Telephone number

PETITION NO. 686 STEVEN LEGGAT 3910 E. EIGHT MILE RD. DETROIT, MICHIGAN 48234 PHONE NO. 313 701-7911



E. EIGHT MILE RD. 204 FT. WD.

WEXFORD AVE. 50 FT. WD.

7.99	20 " "	197	199	" 2027 O 0	.99 7 7
100	1 1 1 1 1 1 1 1 1 1 1 1 1 1 1 1 1 1 1 1		///	K/528//	7000
40	99.9	98 16	99.	98	40
=	511			530	Ξ
=		-/			=
=	509			532	=
=	507			534	Ξ
Ξ					=
=	505			536	=
=	5.0.7		_		=
=				538	=
	501			540) =
	4 9 0	9.98		99.98	40
	% 499	9.98 07 00 88	16 %	5 100 ⁵	12 %

BINDER AVE. 50 FT. WD.

WINCHESTER AVE. 50 FT. WD.



- REQUESTED CONVERSION TO EASEMENT

(FOR OFFICE USE ONLY)

CARTO 91 B

В						
A						
	DESCRIPTION	DRWN	CHKD	APPD	DATE],
	REVI	SIONS]'
DR	AWN BY WLW	CHEC	KED			
DA	^{те} 05-28-15	APPR	OVED			

REQUEST TO CONVERT TO EASEMENT THE EAST/WEST PUBLIC ALLEY, 20 FT. WD. AND THE NORTH/SOUTH PUBLIC ALLEY, 16 FT. WD. IN THE BLOCK BOUND BY BINDER, WINCHESTER, WEXFORD AND E. EIGHT MILE RD.

CIT	Y OF	DETROIT	
CITY EN	GINEERIN	NG DEPARTMEN	Т
5	SURVEY	BUREAU	
JOB NO.	01-01	1	
DRWG. NO.	X 686		

PROVISIONS FOR CONVERSION TO EASEMENT

1. An easement, the full width of the existing right of way, is reserved for the Detroit Water and Sewerage Department for the purpose of installing, maintaining, repairing, removing, or replacing any sewers, water mains, fire hydrants and appurtenances, with the right of ingress and egress at any time to, and over said easement for the purpose above set forth.

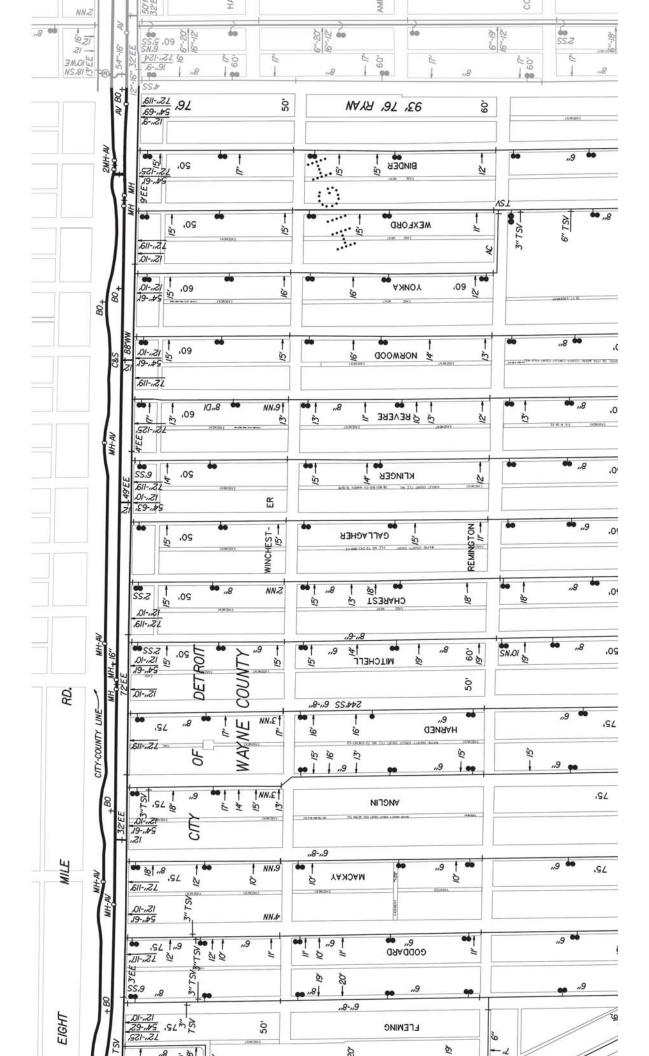
Free and easy access to the sewers, water mains, fire hydrants and appurtenances within the easement is required for Detroit Water and Sewerage Department equipment, including the use of backhoes, bull dozers, cranes or pipe trucks, and other heavy construction equipment, as necessary for the alteration or repair of the sewer or water main facilities.

The Detroit Water and Sewerage Department retains the right to install suitable permanent main location guide posts over its water mains at reasonable intervals and at points of deflection.

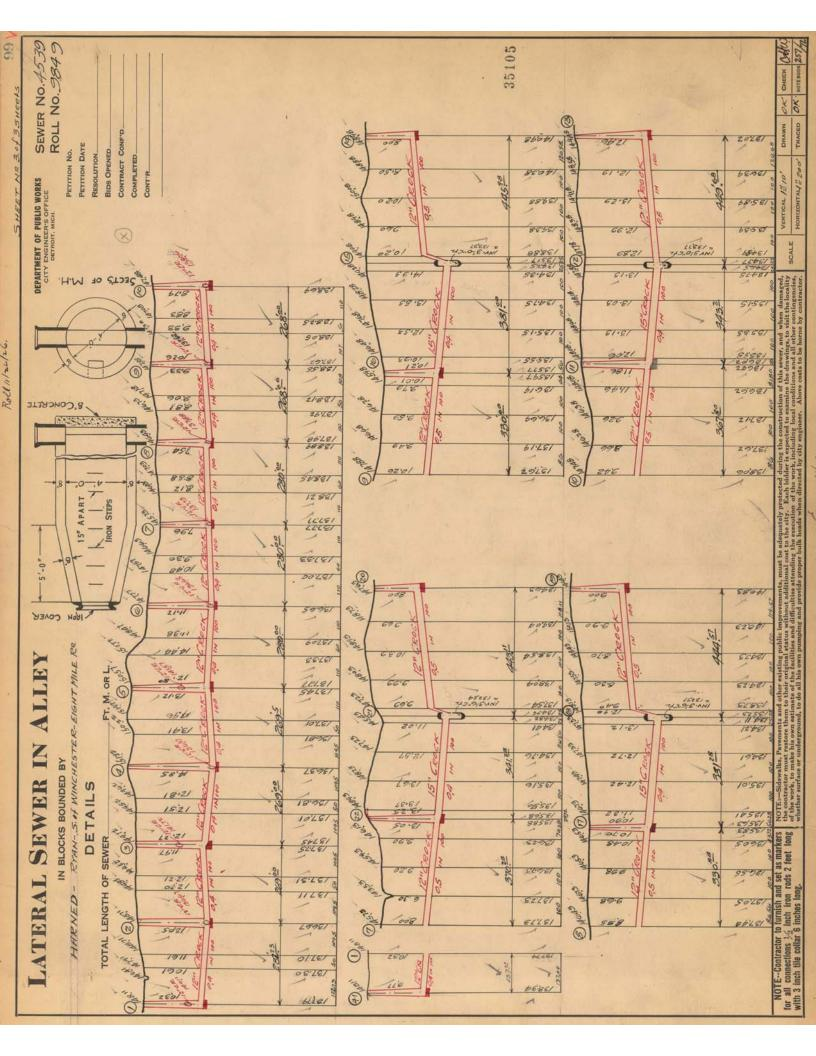
- 2. Said owners of the adjoining property, for themselves, their heirs and assigns, agree that no building or structure of any nature whatsoever, including fences, porches, patios, balconies, etc., shall be built upon or over said easement, or that no grade changes or storage of materials shall be made within said easement without prior written approval and agreement with the Detroit Water and Sewerage Department.
- 3. If at any time in the future, the owners of any lots abutting on said vacated right of way shall request the removal and/or relocation of the aforementioned utilities in said easement, such owners shall pay all costs incident to such removal and/or relocation. It is further provided that if sewers, water mains, and/or appurtenances in said easement shall break or be damaged as a result of any action on the part of the owner, or assigns, then in such event, the owner or assigns shall be liable for all costs incident to the repair of such broken or damaged sewers and water mains, and shall also be liable for all claims for damages resulting from his action.

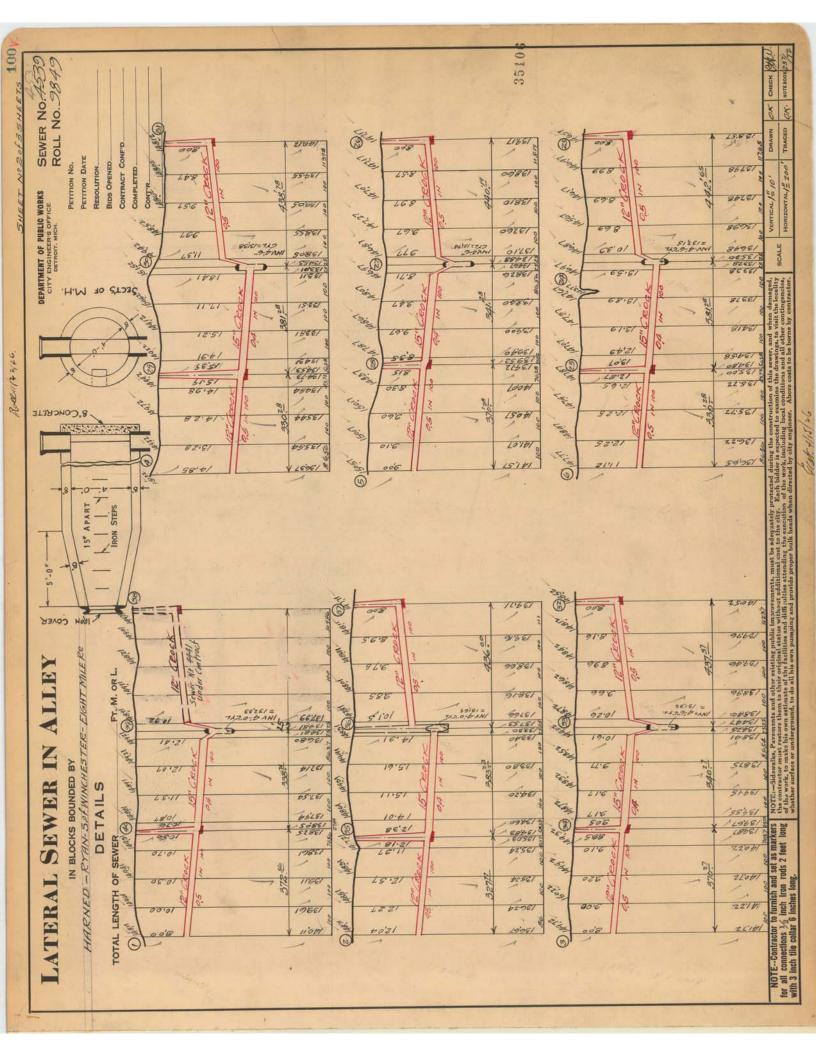
These provisions shall be made part of the City Council's Vacating Resolution.

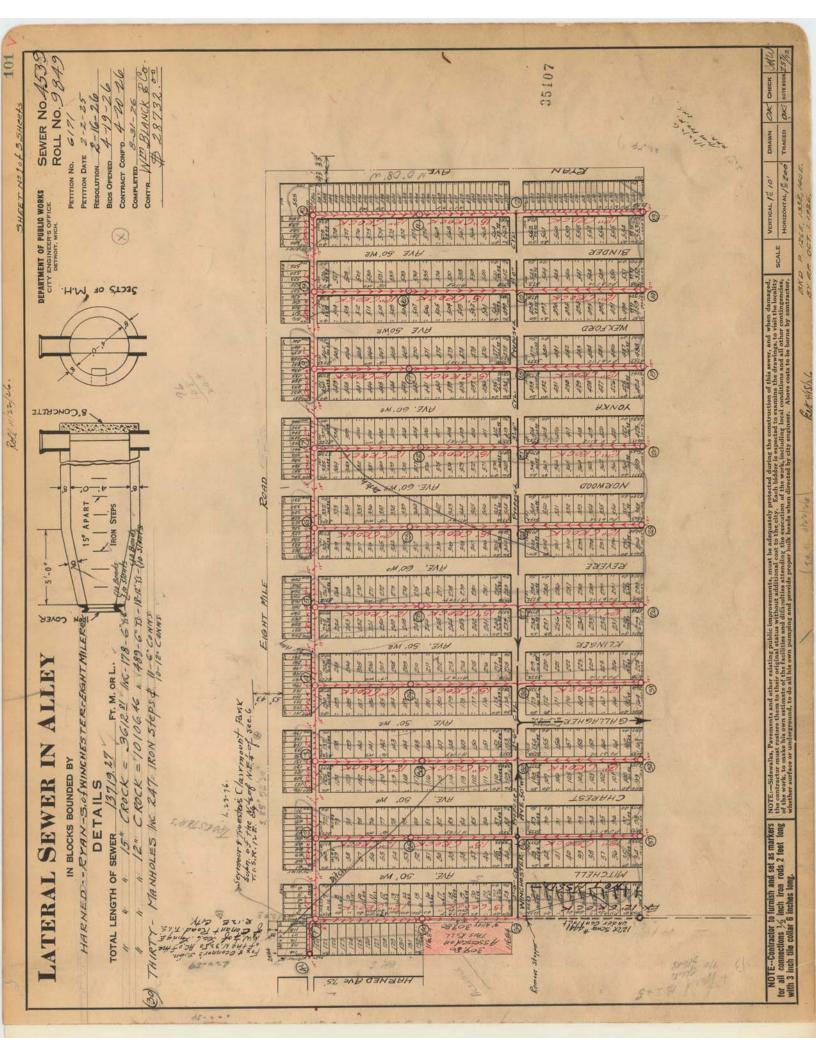
04/08/13











SHEETS N OF SHEET No.

£

ALLEY SEWER IN LATERAL

TO GMILE RID. FROM HARNED TO RYAN.
2461. 84 FT. M. ORL. IN BLOCKS BOUNDED BY S. Or & PARALLEL ALLEY

1

PIPE = 2461. 84 INC 115-6" YS. 15 TOTAL LENGTH OF SEWER

2-12" CON W INC. BO IRON STEPS TEN (10) MANHOLES

- CONTRACTOR OF THE STREET	BHIT ALMBACON	. Second
SIONS.	- B10048R	
OF THE STENSIONS .	ه رسومها	Beings Houseway Birth
o o	one ,	7

MUST BE EITHER PROTECTED D. P. W. MSPECTION. ALL ENSTING TREES (ABOUT AND BACKFILLED WITH CLASS ("CONCRETE, SENER TO BE BUILT UNDER PRIVENTENTS ALL EXISTING COMMECTIONS TO BE BROUGHT DOWN TO IN TUNNEL OF NEW SEWER SEMER TO BE BUILT LIME UNDER DETROIT 20 IN NUMBER) IN NEW SEWER.

D.W. B. M. MACOMS COUNTY D.M. BRASS GAP IN CONCRET 8 479.76 COMPLETED 12-11-33 56. PRICE SEE NOTE o SO. Elis Elev-ROLL NO. BIDS OPENED. SEWER \$ SATUL Rid. DATE DEPARTMENT OF PUBLIC WORKS
CITY ENGINEER'S OFFICE
DETROIT, MICH. N.E. COR. RYDN CONTRACT CONF So. RESOLUTION TIME LIMIT PETITION CONT'R

STATE HIGHWAY DEP'T. MICH. BY

46456

NOTE,-BUILT

OBTAIN PERMISSION FROM THE DEPT, OF PARKS & BLYOS, FOR REMOVAL CONTRACTOR MUST 00

NIDE

FY

504

ROAD

111KE

00

RE-BUILT BETWEEN () AND (3).

SEE 5640A

. INF.

MARNED

CHAMPT TINK OM 99 ROND RYAN (2) (8) BINDER 05 9 ,05 161 161 061 681 881 MEXFORD Sidewalk 8" Water Main 15'Equit & (0) N. 04 5. P.L. 7 0 Rood ,09 311 YONKA 8 Mile t. MO. 9, 9/ 4/0/4 HOW 9 18/ 88/ 64/ 84/ 24/ 9/2 FROM I TO 5.6 FT (Profile .09 NORMOOD WIE (0) 0 LOCATED ,09 REVERE \$ 657 | 857 | 657 | 267 | 557 E thios dinin 16 to old is 9 5 105 137 137 105 105 105 600 69.05 PR'6 KLINGER 68.81 (A) es AF. H. M. JO A POSO (A) 64.64 48 E-64 ,05 CHLLAGHER AVE 105 307 N 167 N (8) 1g 3 13608 EL. 09 13608 EL. 09 bHom of Nov 11.14. 60.00 CHAREST ,09 TAKE 8 Water Main 16 Eath (V) 4411 TTHYTHY

NOTE.-Contractor to furnish and set as markers for all connections \(\frac{1}{2} \graphs \) inch iron rods 2 feet long with 3 inch tile collar 6 inches long.

locations shown. Sidewalks, pave-when damaged the contractor must ments of the Water Board. Sewer relities and difficulties attending the ments, and other existivestore them to their or is to be built in tunnel u execution of the work, to IMPORTANT

SHAPED TO EXACT FIT OF PIR

90 SECTOR TO BE HAND

36

6

28

3

59:161

56:18

29:161

7/18/

61.981

19761

08.2E/ 80

95.881

18.861

18.86/0

19.8818

26.881

E5.6E1

\$

18.

18

18

ADDITIONAL EXCANATION TO BE

BELLS OF PIPE

TRACED BOOKED BY M.E. MORN

MADE FOR

NOTE BOOK

TRACED

HORIZONTAL /= 200

CHECK

DRAWN

1000

VERTICAL

SCALE

LAYING PIPE

METHOD OF

NEGO

CUT. BOTTOM